Progress on Federal Competitive Grants

Submitted by NCTCOG

Funding Agency	Project Name	Executed? Yes/No	Obligated? Yes/No	Agreement Amount (Total = Federal + Match)
Department of Defense	Community Noise Mitigation Program Grants	Yes	Yes	\$4,047,999 🗸
Federal Highway Administration	4 Stations	No	No	\$37,500,000
Federal Highway Administration	Safe Streets for All CrossDFW	No	No	\$6,000,000 √ (approved to proceed on 5/19/2025)
Federal Transit Administration	VA Station	No	Pre-award Authorized	\$11,897,600
Federal Transit Administration	Pilot Planning Grant Trinity Rail Express (TRE)	No	No	\$1,000,000
Federal Highway Administration	North Texas Equitable Electric Vehicle Infrastructure	Yes	Partial, \$14m obligated	\$17,990,529
Federal Highway Administration	Texas Hydrogen and Electric Freight Infrastructure Project	Yes	Partial, \$31m obligated	\$87,500,000
Department of Energy	Houston to Los Angeles on Hydrogen Fuel	Yes	Yes, Stop Work Order	\$107,000
Federal Highway Administration	AllianceTexas Inland Port Project	No	No	 \$261,823,699 √ (approved to proceed on 5/21/2025)
Federal Highway Administration	East Lancaster Avenue Complete Streets and Transit Technology Project	No	No	\$182,000,000 √ (approved to proceed on 5/21/2025)
Sub-total of approved to proceed projects				\$55,047,999
Projects will be removed	Projects will be removed when an Agreement is fully executed and obligated.			

Progress on Federal Competitive Grants

NCTCOG Assisted with Local Government Applications

Funding Agency	Project Name	Executed? Yes/No	Obligated? Yes/No	Agreement Amount (Total = Federal + Match)
Federal Highway Administration	Dallas County Inland Port (DCIP) Multimodal Connectivity Project <i>Submitted by Dallas County</i>	No	No	\$87,015,000 (approved to proceed on 06/02/2025)
Federal Highway Administration	Martin Luther King (MLK), Jr. Boulevard Complete Street & Safety Upgrades Project <i>Submitted by City of Dallas</i>	No	No	\$27,250,000
	\$87,015,000			
Projects will be removed when an Agreement is fully executed and obligated. TOTAL				\$114,265,000



CARA AAA



NCTCOG

2025 TITLE VI PROGRAM UPDATE

REGIONAL TRANSPORTATION COUNCIL 6.12.2025

ransdev

TITLE VI OF THE CIVIL RIGHTS ACT OF 1964



WHO IS PROTECTED

Prohibits discrimination on the basis of race, color, or national origin



WHO MUST COMPLY

Any program or activity that receives federal funds or other federal assistance



TITLE VI PROGRAM: METROPOLITAN PLANNING ORGANIZATION







FREQUENCY

Update every three years

CONTENTS

Describe how the MPO implements Title VI efforts and monitors subrecipients REVIEW

Submit to Federal Transit Administration for review



TITLE VI POLICY STATEMENT

The North Central Texas Council of Governments (NCTCOG), as a recipient of federal financial assistance and under Title VI of the Civil Rights Act of 1964 ensures that no person shall on the grounds of race, color, or national origin be excluded from participation in, be denied the benefits of, or otherwise be subjected to discrimination under any Agency programs or activities.





TITLE VI PROGRAM UPDATES OF NOTE

Updated to reflect revocation of Executive Order 12898 (Environmental Justice in Minority Populations and Low-Income Populations, 1994)

List of transit-related Title VI investigations, complaints, and lawsuits (none)

Summary of outreach efforts made since the last Title VI Program submission

Schedule of subrecipient Title VI Program submissions

Impacts of the distribution of state and federal funds in the aggregate for public transportation projects

Thirty-day public comment period



REGIONAL TRANSPORTATION COUNCIL



TIMELINE

Meeting/Task	Date
Public Meeting, Launch of 30-Day Public Comment Period	March 10, 2025
STTC Information	March 28, 2025
Close of Public Comment Period	April 8, 2025
RTC Information	April 10, 2025
STTC Action – Title VI Policy Statement, Title VI Program	April 25, 2025
Submittal Deadline	May 31, 2025
RTC Action – Title VI Policy Statement, Title VI Program	June 12, 2025
Executive Board Action	June 26, 2025



REQUESTED ACTION

Approval of Resolution Adopting 2025 Title VI Program Update: Title VI Policy Statement Title VI Program

Request NCTCOG Executive Board as FTA Recipient and Designated Recipient to Approve 2025 Title VI Program Update and Title VI Policy





Ken Kirkpatrick General Counsel <u>kkirkpatrick@nctcog.org</u> 817-695-9278



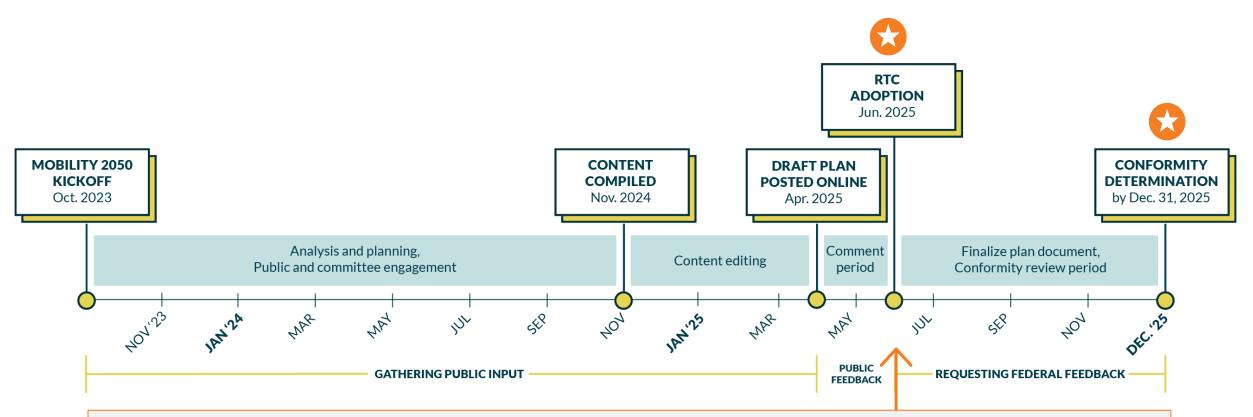
Emily Beckham Program Manager Title VI Coordinator <u>ebeckham@nctcog.org</u> | 817-608-2308





Regional Transportation Council June 12, 2025

Plan Development Timeline



- Plan posted online
- Public comment period completed (April 7th through June 10th)
- Action requested today to recommend RTC adopt Mobility 2050



Major Mobility Plan Components





Final Financial Plan

Full matrix of costs and revenues available in the draft Financial Chapter at <u>www.nctcog.org/planinprogress</u>.

	Mobility 2050	Last Meeting	Δ Today - Previous
Infrastructure Maintenance ¹	<mark>\$29.8</mark>	32.1	Validate/finalize Asset Optimization recommendations
Management & Operations	<mark>25.7</mark>	23.9	Assess/finalize data for transit operations
Strategic Policy Initiatives ²	6.4	6.4	-
Rail & Bus	<mark>57.9</mark>	56.0	Detailed validation of transit programs for rail, bus, and other technologies
Freeways/Tollways, Managed Lanes, and Arterials	<mark>97.5</mark>	97.4	Final refinements to project scope and cost
Total, Actual \$, Billions	\$ <mark>217.3</mark> B	215.8 B	

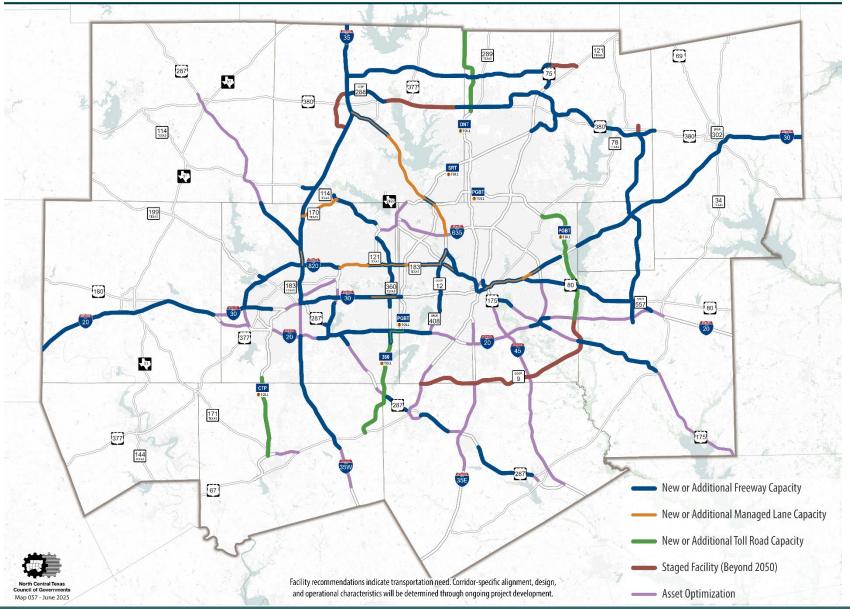
Values may not sum due to independent rounding



¹ Infrastructure Maintenance now includes both transit and roadway. Transit operations and maintenance is assumed to be comprised of 50% maintenance. ² Strategic Policy Initiatives include programs and policy priorities for safety, technology, air quality, sustainable development, and other policy initiatives. ³ The Mobility 2045 Update comparison figures have been reorganized for comparison purposes into the Mobility 2050 categories.

Major Roadway Recommendations

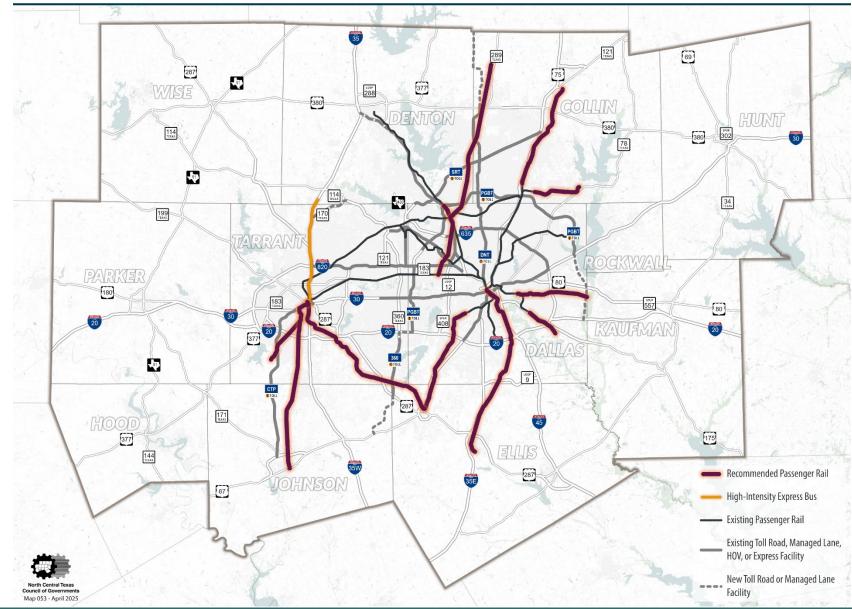






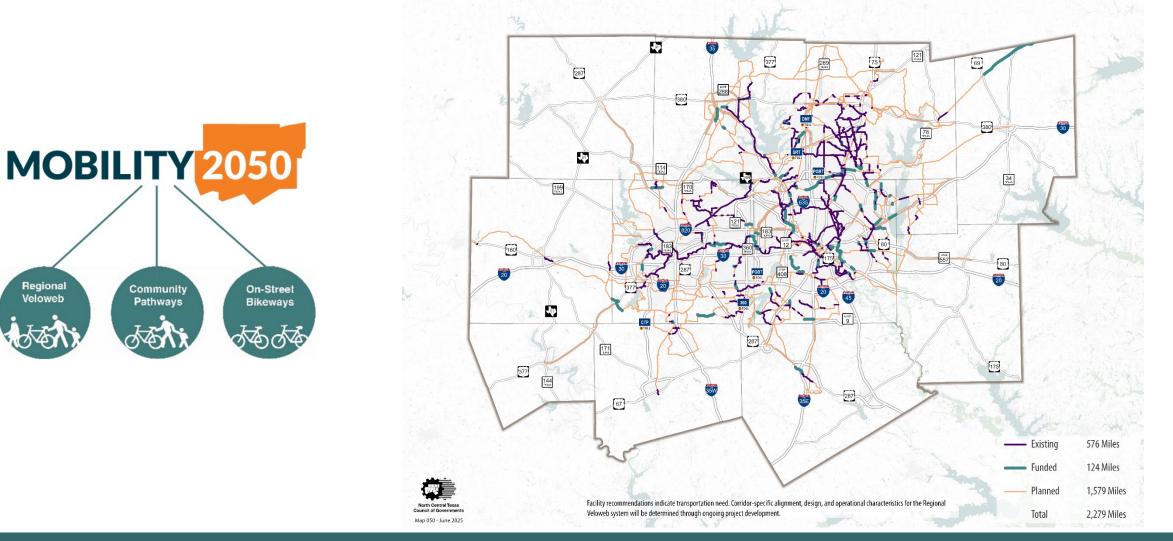


Major Transit Corridor Recommendations





Active Transportation Recommendations Regional Veloweb





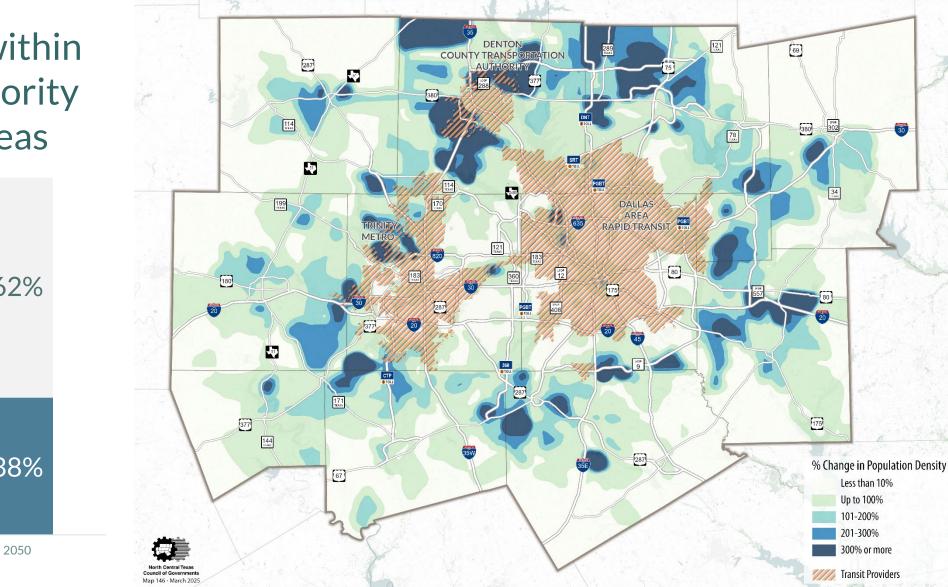
Regional

Veloweb

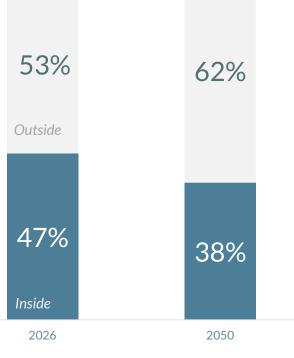
MOBILITY 2050

Population Density Change and Transit Authority Areas

MOBILITY 2050



Population within Transit Authority Service Areas





This map presents a smoothed, interpolated representation of population change using rasterized Traffic Analysis Zones (TAZs). The interpolation process may introduce artificial growth patterns in areas where no actual development is expected. This visualization is intended for illustrative purposes only. For precise population change data, please refer to the original TAZ-based dataset.

Policies and Programs: Highlights

- Reorganized/updated Air Quality, Clean Fuels, and Freight programs and policies, but majority carry over from previous plan
- Updates to land use and mobility options policies and programs to reflect Transit 2.0 recommendations
- New Policy Bundle policy and program offer flexibility for timing when rounds are opened and allow for continuous improvement

Full policy and program listings available at <u>www.nctcog.org/planinprogress</u>, including technical and editorial changes through public comment period.

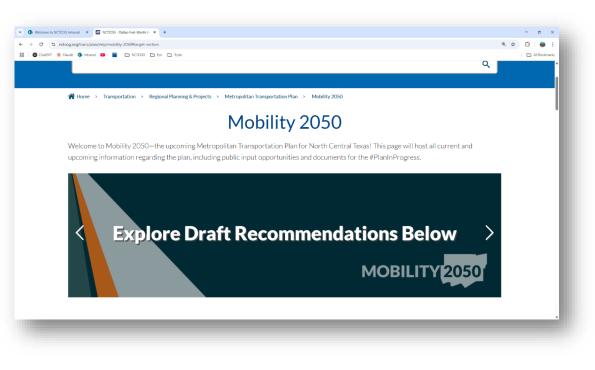


Public Comment Period

Comments Received since April 7*

- Rockwall Outer Loop alignment
- Partner input clarifying recommendations
- Transit boundary expansion
- Network planning for automated vehicles
- Muscogee Nation coordination
- FM 55 in Ellis County
- General support for the Plan

www.nctcog.org/PlanInProgress





Transportation Conformity

2025 Transportation Conformity Analysis

PURPOSE

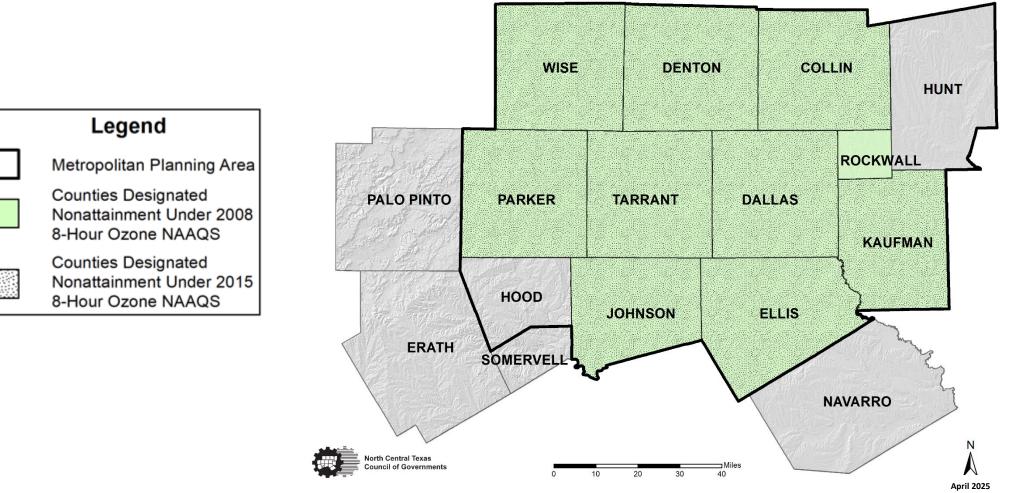
Required by Federal Legislation

<u>Demonstrates</u> that projected emissions from transportation projects are within emission limits (Motor Vehicle Emissions Budgets) established by the State Implementation Plan (SIP)

<u>Ensures</u> federal funding and approval is applied to transportation projects that are consistent with air quality planning goals

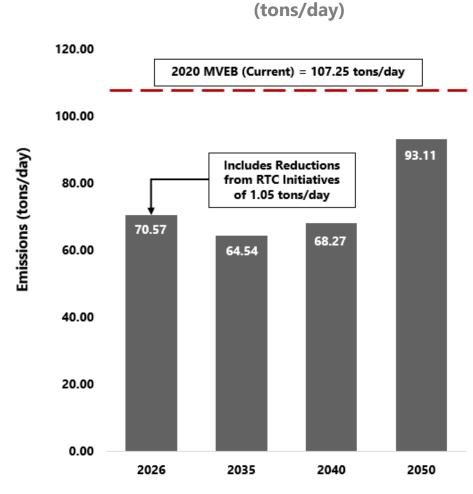


Nonattainment Areas Under the 8-Hour Ozone Standards



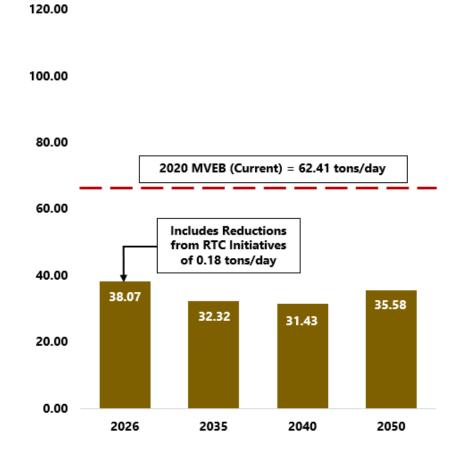


2025 Transportation Conformity Analysis Results



Nitrogen Oxides (NO_x)

Volatile Organic Compounds (VOC) (tons/day)



MVEB = Motor Vehicle Emission Budget

2025 Transportation Conformity Analysis Results

OBSERVATIONS AND INTERPRETATION

- Vehicle Miles Traveled
- Speeds
- Vehicle Technology
- Rural/Suburban Sprawl



Schedule to Adoption

Time Frame	Milestone	
February 2025	Financial Plan and Roadway Recommendations (Information)	
March 2025	Demographic Review and Transit Recommendations + Programs (Action)	
April-May 2025	Required 60-day Public Comment Period RTC Information (Plan and Air Quality)	
June 2025	RTC Action to Adopt Mobility 2050	
July – December 2025	25 Federal Transportation Conformity Review Period	



Action Requested

The Regional Transportation Council passes resolution adopting Mobility 2050 as the Metropolitan Transportation Plan for the North Central Texas region and approves the 2025 Transportation Conformity as presented.



Amended Resolution

The resolution was amended in paragraph 6 to correct the federal regulatory reference for Transportation Conformity from <u>40 CFR</u> <u>90 to 40 CFR 93</u>.



Mobility Plan Contacts Conformity Contacts

Amy Johnson Principal Transportation Planner ajohnson@nctcog.org | 817-704-5608



Brendon Wheeler, P.E., CFM Senior Program Manager bwheeler@nctcog.org | 682-433-0478

Dan Lamers, P.E. Senior Program Manager <u>dlamers@nctcog.org</u> | 817-695-9263



Vivek Thimmavajjhala

Senior Transportation System Modeler

vthimmavajjhala@nctcog.org | 817-704-2504



Jenny Narvaez **Program Manager** <u>jnarvaez@nctcog.org</u> | 817-608-2342



Chris Klaus

Senior Program Manager

cklaus@nctcog.org | 817-695-9286



Grant Application Partnership

for the Cotton Belt Trail Next Phase (3a)

Kevin Kokes Regional Transportation Council June 12, 2025



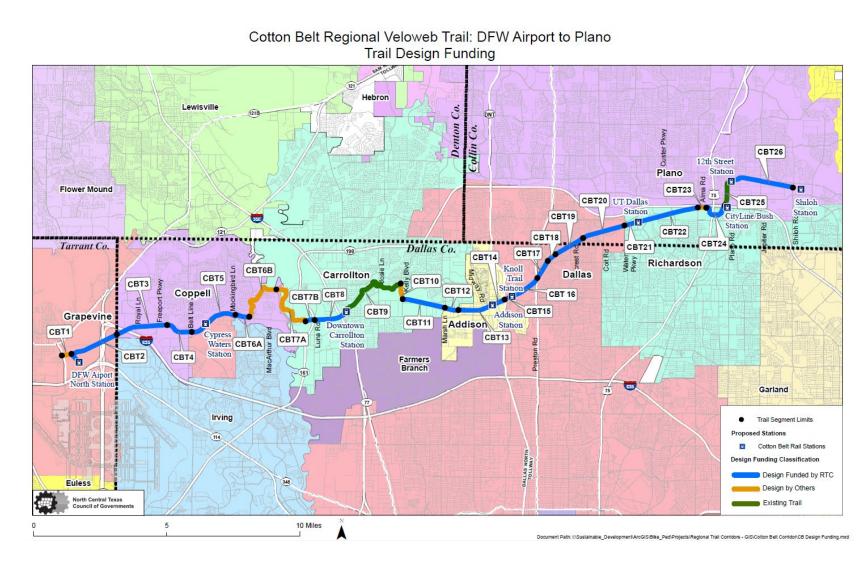


TxDOT 2025 TA Call-for-Projects: Project Categories

Project Category	Eligible Activities	Eligible Entity	Local Match (without TDCs)	TDC eligibility**	Project Funding	
Community- Based	Preliminary Engineering & Construction	 Outside of TMA & <200k <u>or</u> Inside of TMA* & <50k in population 	20%		\$250,000 to \$5 million per project	
Large Scale	Preliminary Engineering & Construction			Ø	\$5 to \$25 million per project	4
Network Enhancements	Projects with limited construction elements to enhance bike/ped infrastructure with limited or no design and no ROW acquisition	Any Population Areas	20%	V	TBD	
Non- Infrastructure	Non-motorized planning documents (e.g., Pedestrian Safety Action Plans) & design activities up to 30% final design				TBD	

*TMAs (Transportation Management Areas) have populations greater than 200,000 and are responsible for competitively awarding their own TA funding.

HISTORY: Cotton Belt Regional Trail



- Regional priority
- Seven cities in three counties
- 24+ miles of trail
- DART partnership to implement with the Silver Line Rail
- Engineering complete
- Phase 1 construction (critical bridges) nearly complete
- Phase 2 construction underway

Cotton Belt Trail Phase 3a (TxDOT 2025 TA Call for Projects Application)

Cotton Belt Trail Phase 3a Segments



- Proposed Phase 3a Segments (4.4 Miles)
- Phase 2 Segments (11 Miles)
- Phase 1 Segment
- ---- Trail Designed (Construction Funding by Other Sources)
- Existing Trail

Cotton Belt Trail Phase 3a (TxDOT 2025 TA Call for Projects Application)


- Silver Line Rail Stations
- --- Silver Line Rail Under Construction

TxDOT 2025 Transportation Alternatives Program Call for Projects Cotton Belt Trail Application (Draft Budget)

PROJECT SCOPE	COST / FUNDING					
DESCRIPTION/LIMITS	TOTAL COST	EXISTING FEDERAL FUNDS (Programmed)	EXISTING LOCAL FUNDS (Programmed)	REQUESTED FEDERAL GRANT FUNDS (TxDOT)	REQUESTED ADDITIONAL FEDERAL FUNDS (STBG / CMAQ)	LOCAL FUNDS (Regional Toll Revenue)
Construct approximately 4.4 miles of trail, bridges, signals, and intersection crossings in Addison, Carrollton, Coppell, and Dallas	\$48M	~\$5.8M	~\$4.7M	\$25 M	\$7.6M	\$4.9M

Anticipated Schedule

Date	Milestone
January 2025	TxDOT Opened Call for Projects
February 2025	Preliminary Application Due (NCTCOG staff finalized materials for DART submittal)
May 23,	Surface Transportation
2025	Technical Committee Action
June 12,	Regional Transportation Council
2025	Action
June 20,	Detailed Applications Due
2025	(submittal by DART)
October	Anticipated Texas Transportation
2025	Commission Award



Requested Action

Regional Transportation Council Approval of:

- The partnership with DART to submit the large-scale construction application to the TxDOT 2025 Transportation Alternatives Program Call for Projects requesting \$25M in federal funding for Cotton Belt Trail Phase 3a.
- The additional contribution of \$7.6M federal Surface Transportation Block Grant/Congestion Mitigation and Air Quality Improvement Program funds and \$4.9M Regional Toll Revenue funds for non-federal match should the project be selected for funding award.
- Directing staff to administratively amend the Transportation Improvement Program (TIP), the Statewide TIP and other planning/administrative documents to incorporate these changes, if awarded funding.

Contact Us


<u>Karla Windsor, AICP</u> Senior Program Manager <u>kwindsor@nctcog.org</u> (817) 608-2376



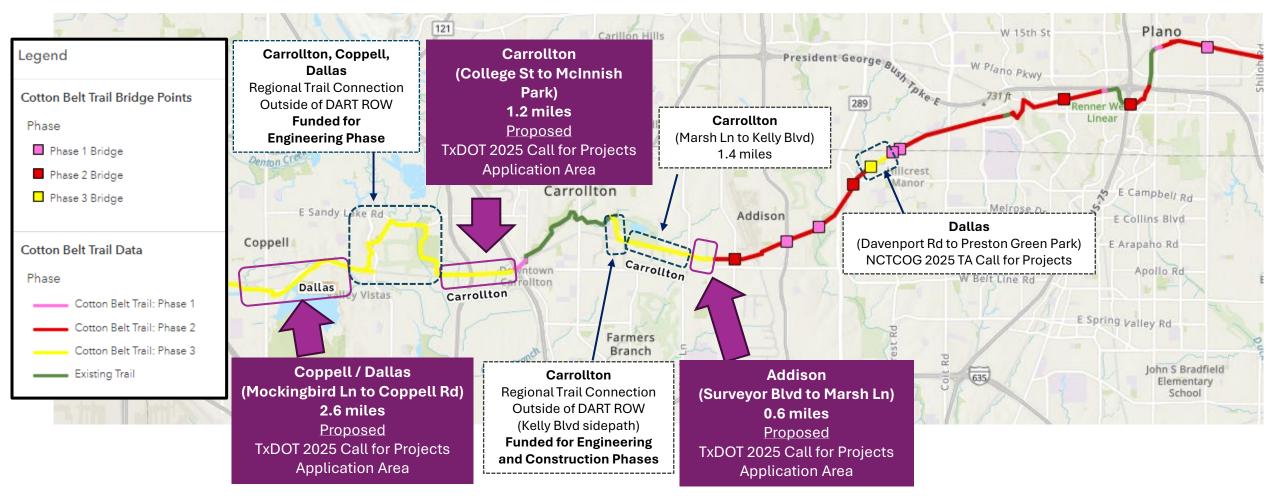
Kevin Kokes, AICP Program Manager kkokes@nctcog.org (817) 695-9275



<u>Chris Nelson</u> Senior Planner <u>cnelson@nctcog.org</u> (817) 704-1513



Anticipated Regional Trail Construction Phases





NCTCOG PRESENTATION Managed Lane Policy, High Occupancy Vehicle 2+/3+ Subsidy Funding, and HOV Quarterly Report

CHRISTIE J. GOTTI | REGIONAL TRANSPORTATION COUNCIL | 6.12.2025

CURRENT RTC MANAGED LANE VEHICLE OCCUPANCY POLICIES*

- High-Occupancy Vehicles (HOVs) are defined as vehicles with 2+ occupants (HOV 2+) and all motorcycles
- HOV 2+ receive a 50% discount during the morning and afternoon peak periods
- HOV 2+ pay the full toll rate in the off-peak period
- To be eligible for the HOV discount, travelers must pre-register through the GoCarma app and agree to follow app usage rules

*Summarized and adapted from occupancy-related policy sections in Regional Transportation Council (RTC) Tolled Managed Lane Policies, updated March 10, 2016, and related subsequent RTC actions.

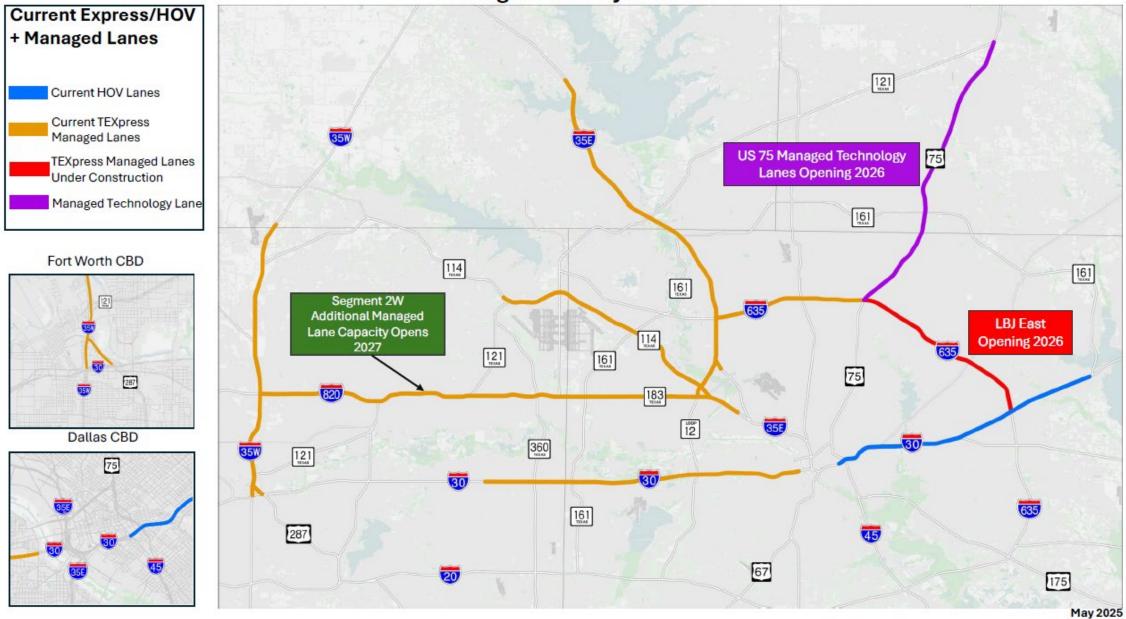


MANAGED LANE HOV DISCOUNT PRINCIPLES

- Maximize throughput of managed lanes during peak periods
- Strategy to come into compliance with federal air quality standards
- Occupancy verification, not enforcement (apply correct toll)
- Eligibility to receive discount is voluntary
- Seamless to user and requires little to no user interaction after initial registration
- Discount is currently paid through Regional Toll Revenue (RTR) funds approved by RTC
- Discount applies to all managed lanes, but RTC only pays for reimbursement on North Tarrant Express (NTE) and Lyndon B. Johnson (LBJ) Express systems
- Policy allows that RTC will reevaluate when to move from HOV 2+ to HOV 3+ when appropriate
- RTC last discussed HOV 2+/3+ policy in October 2016



Managed Lane System

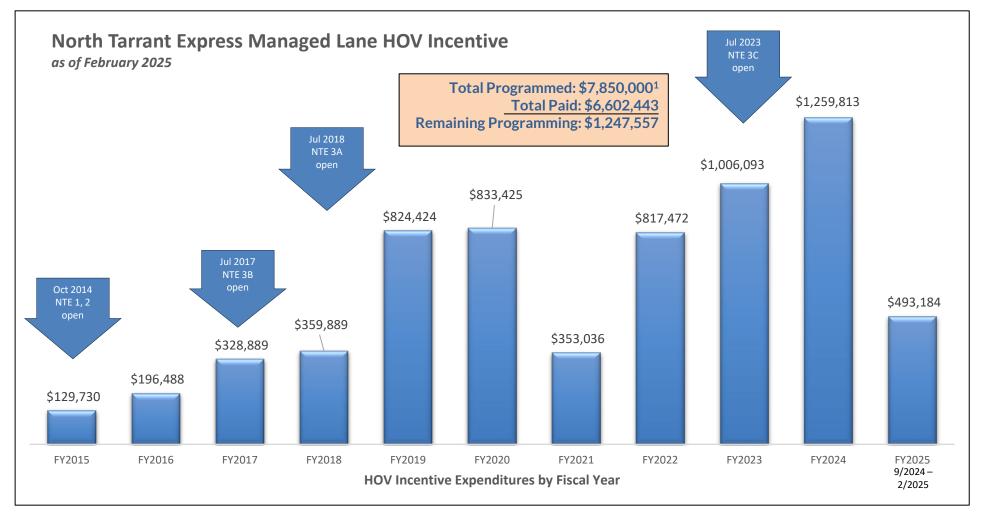


POLICY DISCUSSION

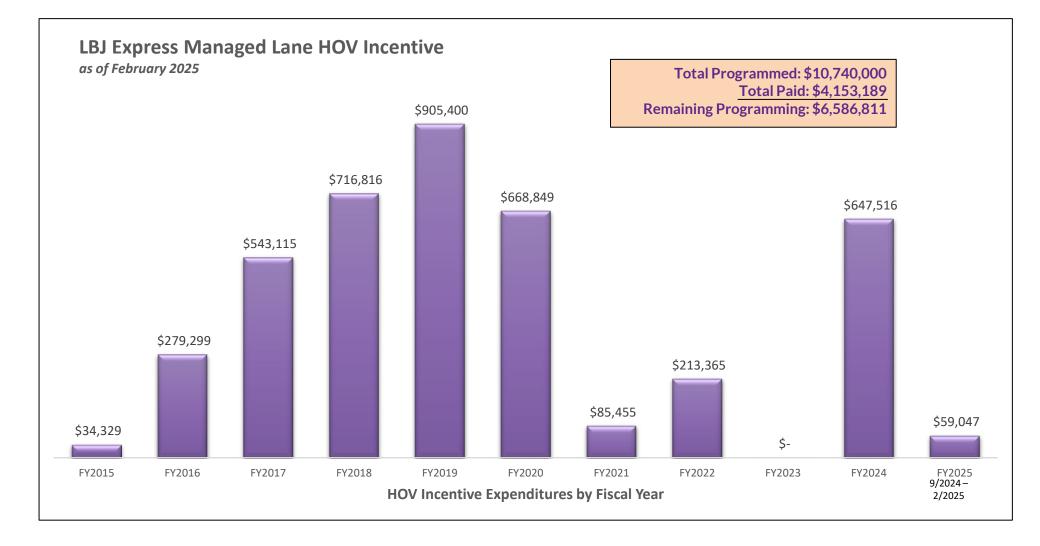
- Approved funding for NTE is being depleted
 - Funding for the NTE subsidy was increased by \$1 million in April 2025
- Approved funding for LBJ Express has lasted longer than anticipated
 - Funds for LBJ Express have several more years before being depleted
- As system has grown, HOV discount reimbursements have grown
- HOV discount will phase out after the air quality attainment maintenance period
- Policy Question:
 - Approve additional funding for HOV reimbursements on NTE system, or
 - Move from HOV 2+ to HOV 3+ (would still require additional funding for NTE)



HOV INCENTIVE EXPENDITURES - NTE



HOV INCENTIVE EXPENDITURES – LBJ EXPRESS



LANE MILES VS. PROGRAMMING COMPARISON

Lane Miles vs April 2025 RTC-Approved Programming Percentage

Facility	Lane Miles ¹	% of Total Lane Miles	Current RTR Programming ²	% of Total Programming	
NTE 1, 2, 3	114	60.96%	\$ 7,850,000	42.23%	
LBJ Express	73	39.04%	\$ 10,740,000	57.77%	
Total	187	100.00%	\$ 18,590,000	100.00%	
¹ Lane miles provided by TyDOT					

¹Lane miles provided by TxDOT

²As of April 2025 RTC Approval

NTE managed lanes are more extensive than originally anticipated.

PROGRAMMING BALANCE PROJECTIONS

- Programming for the NTE Managed Lane, including the \$1 million approved by the RTC in April 2025, is projected to last through December 2025
- Programming for the LBJ Express Managed Lane is projected to last through December 2034
- To extend NTE Managed Lane programming through the end of the current GoCarma contract in 2030, staff recommends adding \$5.6 million

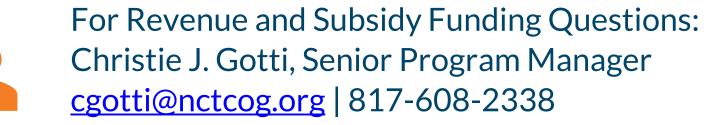
PROPOSED ACTION FOR HOV SUBSIDY FUNDING

- Request RTC approval to:
 - Increase funding for NTE HOV 2+ by \$5.6 million RTR (no local match)
 - Reaffirm existing RTC policy that HOVs are subsidized for 2+ occupants
 - Amend the Transportation Improvement Program (TIP)/Statewide Transportation Improvement Program (STIP) and updating any administrative and/or planning documents as needed to incorporate the project funding

CONTACT US

For GoCarma Questions: Natalie Bettger, Senior Program Manager <u>nbettger@nctcog.org</u> | 817-695-9280

For Managed Lane Policy Questions: Dan Lamers, Senior Program Manager <u>dlamers@nctcog.org</u> | 817-695-9263



2025 Transportation Alternatives Call for Projects

Funding Recommendations for the North Central Texas Region

Regional Transportation Council Karla Windsor, AICP Senior Program Manager







Call for Projects opened October 25, 2024, and closed January 17, 2025

Approximately \$56 million in federal funding was available (FY26 – FY28)

Project Activity	Minimum Federal Funding Award per Project (Targets)	Maximum Federal Funding Award per Project (Targets)
Construction	\$3,000,000	\$10,000,000
Safe Routes to School Planning	\$200,000	\$500,000



Eligible Project Activities

May include:

- Safe Routes to School Planning (NEW)
- Safe Routes to School Construction Projects
- Shared-Use Paths (Trails)
- On-Street Bikeways
- Sidewalks, Crosswalks, Curb Ramps
- Sidewalks and Bikeways to Transit
- Pedestrian and Bicycle Safety Countermeasures and Technology
- Protected Intersections



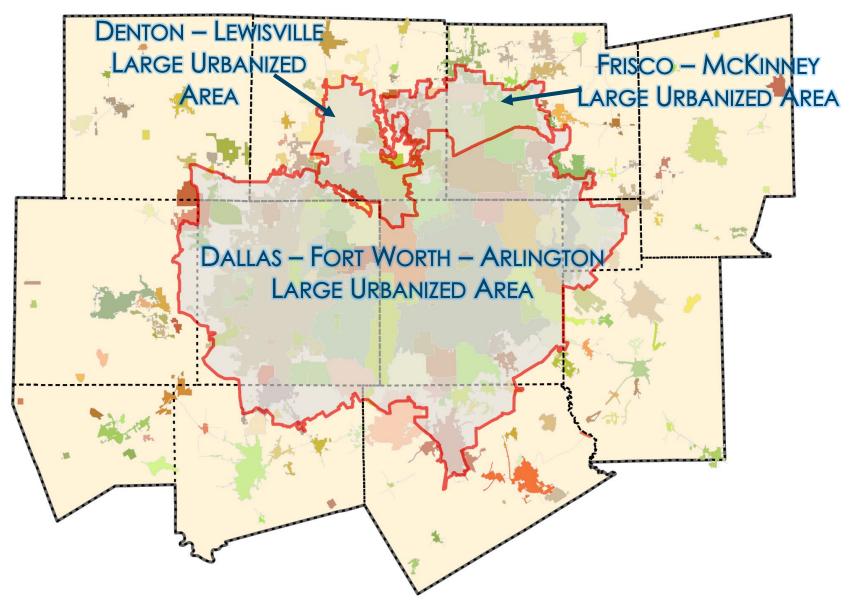


Eligible Project Areas

Legend

Large Urbanized Areas

All proposed projects must be within one of the three large urbanized areas (exceeding 200K population)





Match Requirements

Construction-implementation projects

- Engineering and Environmental Phases: <u>100 percent locally funded</u>
- Construction Phases: <u>Minimum 20 percent local match*</u>

Safe Routes to School planning: Minimum 20 percent local match*

*Local match must be cash or Transportation Development Credits (TDCs)

- Agencies may request Regional Transportation Council (RTC) "Regional" TDCs (in lieu of a local match) for projects implementing the Regional Veloweb as identified in Mobility 2045 (2022 Update). Use of Regional TDCs is limited to two applications per agency.
- No in-kind contributions.



Application Categories and Evaluation Criteria

Active Transportation

Regional Network Connectivity Access to Major Destinations Project Readiness and Other Factors Safety and Comfort Congestion Reduction Equity*

Safe Routes to School (Construction)

Problem Identification and Solution Planning Support Potential to Increase Walking/Biking Project Readiness and Other Factors

Equity*

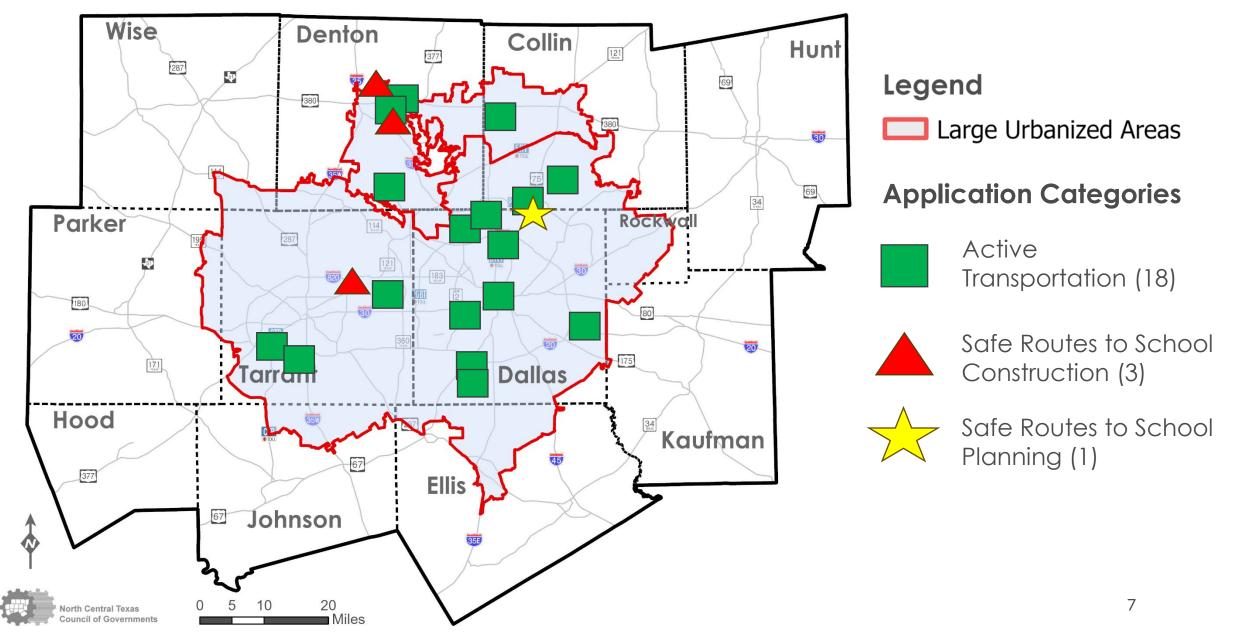
Safe Routes to School (Planning)

Problem Identification and Solution Proposed Plan Elements Potential to Increase Walking/Biking Proposed Planning Process Equity*

* Removed per Federal Guidance.



Project Applications Received (22)



Applications and Requested Federal Funding 2025 Transportation Alternatives Call for Projects

	West Subregion (Fort Worth District)	East Subregion (Dallas District)	Total
Number of Applications Received	5	17	22
Active Transportation (18 Applications)	\$ 21,544,000	\$ 88,225,404	\$ 109,769,404
Safe Routes to School (construction) (3 Applications)	\$ 5,336,000	\$ 8,256,000	\$ 13,592,000
Safe Routes to School (planning) (1 Application)	\$ O	\$ 400,000	\$ 400,000
Total Requested Federal Funding	\$ 26,880,000	\$ 96,881,404	\$ 123,761,404



Adjusted Application Scoring

	•	· · ·		
Activ	e Transportation Applica	tion Category		
#	Project Sponsor	Project Name	Original Score	New Score
1	Town of Addison	Westgrove Drive / Quorum Drive Bike Lanes to Silver Line / Cotton Belt Trail	83	88
2	City of Dallas	Cotton Belt Trail (Davenport Road to Preston Green Park) & Marni Kaner Trail Extension	70	77
3	Dallas County	Chalk Hill Trail Phase 2	74	71
4	City of Frisco	Frisco Square Regional Veloweb Connection and Cottonwood Creek Trail	63	69
5	City of Denton	Sycamore Trail Sidepath	71	68
6	City of Carrollton	T. C. Rice Trail	68	67
7	City of Fort Worth	McPherson-Summer Creek Safe Streets	61	65
8	City of Plano	Los Rios Park Trail	60	64
9	City of Crowley	Main Street Trail Extension	60	63
roje	cts Not Recommended for	Funding		
10	City of Dallas	San Jacinto Cycle Track	50	53
11	Town of Flower Mound	Community Shared Use Path	47	51
12	City of DeSoto	Pleasant Run Road	45	46
13	City of DeSoto	Westmoreland Road	45	46
14	City of Bedford	Bedford Road Beautification - Alternative A	44	46
15	City of Denton	McKinney Street Sidewalks and Sidepath	49	45
16	City of Bedford	Bedford Road Beautification - Alternative B	41	43
17	Town of Sunnyvale	Rails to Trails Phase 2	39	42
	i -	ruction) Application Category		
#	Project Sponsor	Project Name	Original Score	New Score
1	City of Richland Hills	Safe Routes to School - Cheney Hills Elementary	79	58
	City of Denton	Newton Rayzor Elementary School SRTS	70	56
roje	cts Not Recommended for			
3	City of Denton	Sam Houston Elementary School SRTS	59	47
	Doutoo to Cohool /Diama:	nd) Application Octodom		
ate #	Routes to School (Planni Project Sponsor	Project Name	Original Score	New Score
1	City of Richardson	Richardson SRTS Program	91	75
<u> </u>		ואטומועסטו סרוס רוטצומוו		/5

Federal Funding Recommendations 2025 Transportation Alternatives Call for Projects

Project Sponsor	Project Name	Application Category	Recommended Funding Award	
			TA Funds	TDCs
City of Carrollton	T. C. Rice Trail	Active Transportation	\$ 10,000,000	272,000
City of Crowley	Main Street Trail Extension	Active Transportation	\$ 1,856,000	-
City of Dallas	Cotton Belt Trail (Davenport Road to Preston Green Park) and Marni Kaner Trail Extension	Active Transportation	\$ 6,340,000	1,238,000
City of Denton	Sycamore Trail Sidepath	Active Transportation	\$ 3,000,000	-
City of Denton	Newton Rayzor Elementary School SRTS	Safe Routes to School (Construction)	\$ 4,584,000	-
City of Fort Worth	McPherson-Summer Creek Safe Streets	Active Transportation	\$ 4,072,000	-

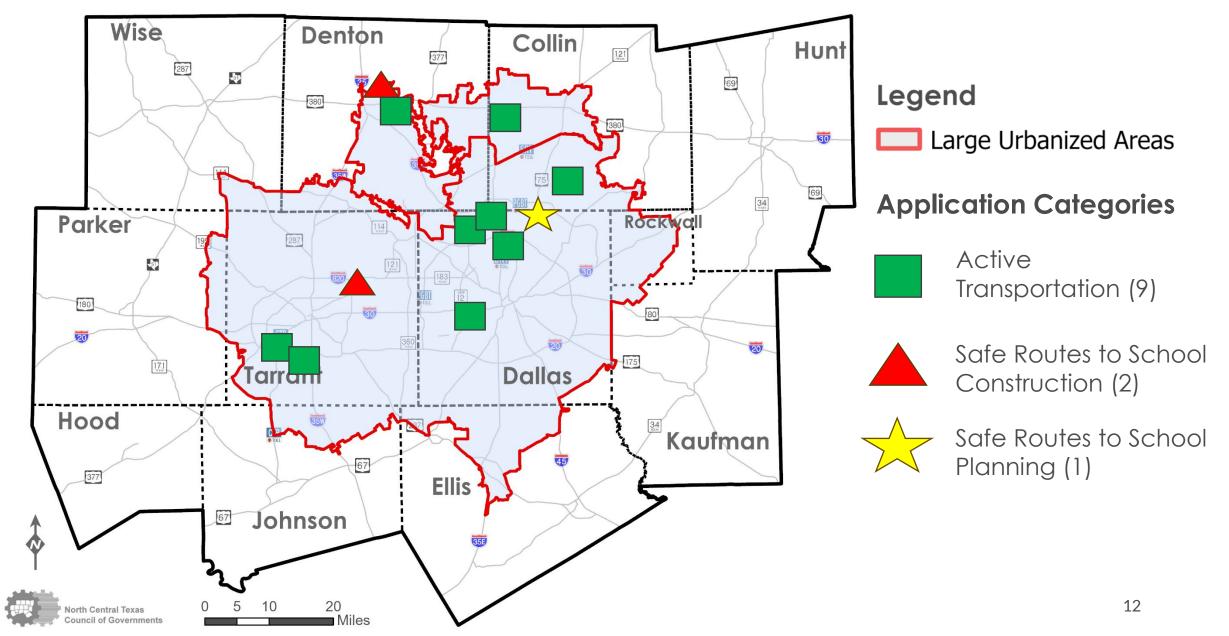


Federal Funding Recommendations (cont.) 2025 Transportation Alternatives Call for Projects

Project Sponsor	Project Name	Application Category	Recommended Funding Award	
			TA Funds	TDCs
City of Frisco	Frisco Square Regional Veloweb Connection and Cottonwood Creek Trail	Active Transportation	\$ 4,048,000	-
City of Plano	Los Rios Park Trail	Active Transportation	\$ 4,410,000	882,000
City of Richardson	Richardson SRTS Program	Safe Routes to School (Planning)	\$ 400,000	-
City of Richland Hills	Safe Routes to School - Cheney Hills Elementary	Safe Routes to School (Construction)	\$ 4,784,000	-
Dallas County	Chalk Hill Trail Phase 2	Active Transportation	\$ 10,000,000	-
Town of Addison	Westgrove Drive / Quorum Drive Bike Lanes to Silver Line / Cotton Belt Trail	Active Transportation	\$ 6,142,664	-



Recommended Projects (12)



Summary of Recommended Funding Awards

Subregion	Federal (Transportation Alternatives)	Local Match	Transportation Development Credits	Grand Total
East	\$48,924,664 (82%) ¹	\$ 9,203,666	2,392,000	\$ 58,128,330
West	\$ 10,712,000 (18%) ¹	\$ 2,678,000	-	\$ 13,390,000
Total	\$ 59,636,664 (100%) ²	\$ 11,881,666	2,392,000	\$71,518,330

¹Recent CMAQ and/or Carbon Reduction Program (CRP) awards offset this imbalance so overall air quality funding programs are in balance.

²Includes partial funding from FY 25 and FY 29.



Schedule

Milestone	Date
Bicycle and Pedestrian Advisory Committee – Information on Call for Projects	August 21, 2024
Surface Transportation Technical Committee - Action to Open Call for Projects	September 27, 2024
Regional Transportation Council - Action to Open Call for Projects	October 17, 2024
Call for Projects Opened	October 25, 2024
Call for Projects Public Workshop	October 29, 2024
Call for Projects Closed (Applications Due)	January 17, 2025
Review of Projects / Scoring by NCTCOG Staff	January – March 2025
Public Meeting	April 7, 2025
Surface Transportation Technical Committee - Action to Approve Recommended Projects	April 25, 2025
Regional Transportation Council - Action to Approve Recommended Projects	June 12, 2025
Deadline for Project Sponsors to Submit Transportation Improvement Program Modifications (November 2025 Cycle)	June 27, 2025
Deadline for Project Sponsors to Execute Agreements with TxDOT	May 8, 2026
Deadline for Project Sponsors to Open Bids and Obligate Funds	August 31, 2028



Requested Action

Recommend Approval of:

- The list of projects to fund through the 2025 Transportation Alternatives Call for Projects, as provided in this item.
- Administratively amending the TIP/STIP and other planning/administrative documents to incorporate these changes.
- Program rules that:
 - Project sponsors must execute an agreement (AFA) with TxDOT within one year of the funding award by the RTC/inclusion in the TIP/STIP.
 - Projects must advance to construction within three fiscal years of the funding award by the RTC or the funding may be reprogrammed.



Contact Us



<u>Karla Windsor, AICP</u> Senior Program Manager <u>kwindsor@nctcog.org</u> (817) 608-2376



Kevin Kokes, AICP

Program Manager kkokes@nctcog.org (817) 695-9275 Devia Joshi Transportation Planner djoshi@nctcog.org (682) 320-2842



Shawn Conrad, PhD Program Manager

<u>sconrad@nctcog.org</u> (817) 704-5695



Daniel Snyder, AICP

Senior Transportation Planner <u>dsnyder@nctcog.org</u> (817) 608-2394



STRATEGIC SELECTION OF SAFETY CORRIDORS

REGIONAL TRANSPORTATION COUNCIL June 2025

ransder

\$54 Million Regional Transportation Council Safety Program (DFW Region) FY 24-26

Category	Final
Speed Enforcement ¹	\$7 Million
Speed Education ²	\$2 Million
Bicycle/Ped Education ²	\$2 Million
Bicycle/Ped Engineering ³	\$10 Million
Freeway Operations Engineering and Intercity Connections ³	\$25 Million
Youth Safety Program	\$4 Million
Other	\$4 Million
 ¹ Increased Law Enforcement Presence ² Enhance Existing Education Campaigns – Drive Aware N. Texas and Look Out Texans ³ Identify Through Roadway Safety Audit and Regional Safety Plans 	\$54 Million

PROGRAM OVERVIEW

NCTCOG will utilize data to identify high speed corridor and work with local law enforcement agencies to increase police presence on corridors to help reduce serious crashes and fatalities. **Partner with enforcement agencies to combat aggressive driving and road rage**.



FUNDING AVAILABLE

\$6,250,000 (FY2025 & FY2026)

Funding Split:

69% Eastern Sub-Region = \$4,300,000 31% Western Sub-Region = \$1,950,000 Local Match – Transportation Development Credits (TDCs)



PARTNER AGENCY ELIGIBILITY

- Public Sector Partner Agencies within the 12-County Non-Attainment Area (Cities, TxDOT, Etc.)
- Personnel and Equipment

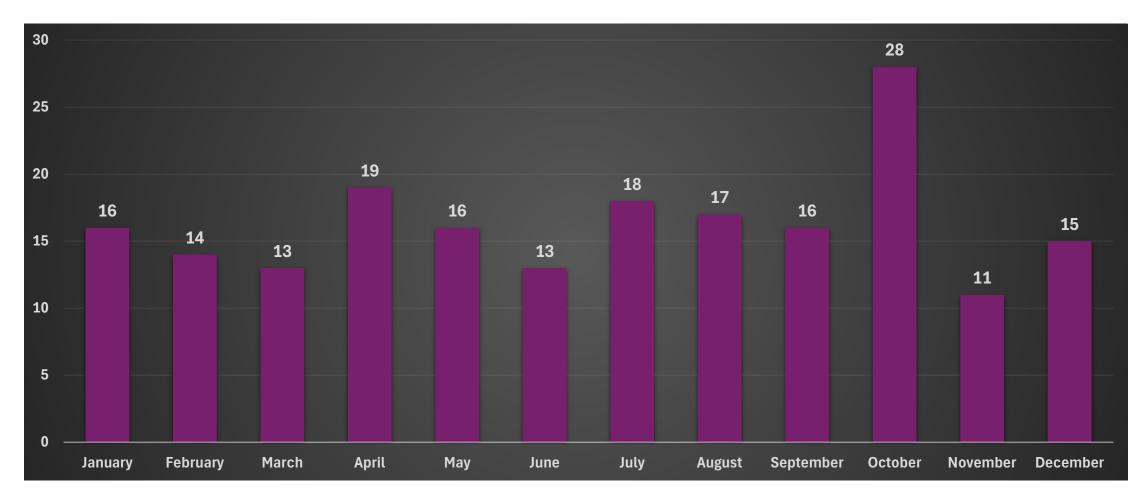


PROPOSED FILTERING CRITERIA

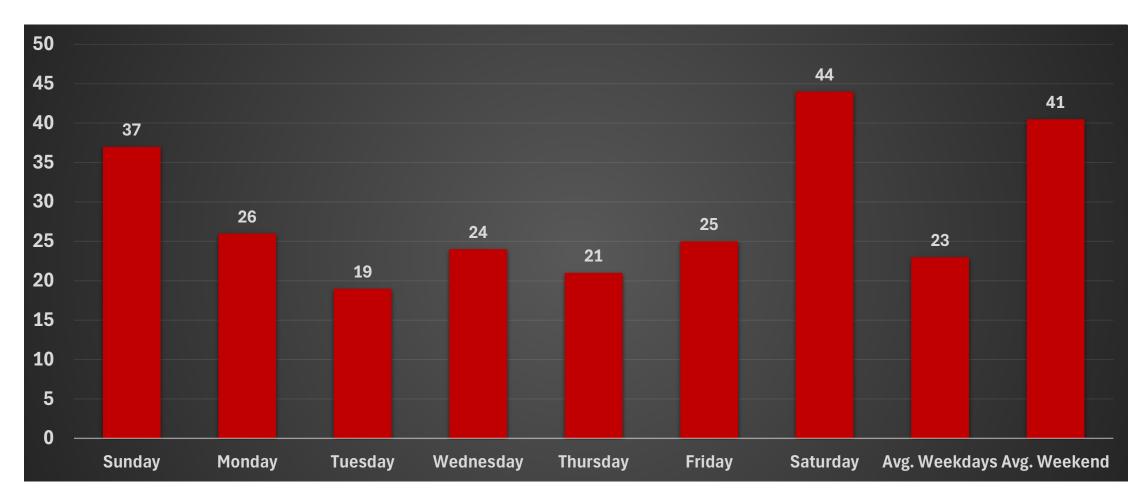
- 1- High Speed Facilities
 - Freeways (Not Toll Roads)
- 2 Identify High Crash Characteristics
 - Month, Day of Week and Time of Day
 - Data Source: TxDOT Crash Record Information System
- 3 Identify High Speed Corridors
 - Corridors with Highest Speeds in Both Data Sets.
 - **Data Source:** TxDOT Side-Fire Devices (1-minute intervals)
 - Regional Integrated Transportation Information System (RITIS) (5-minute intervals)



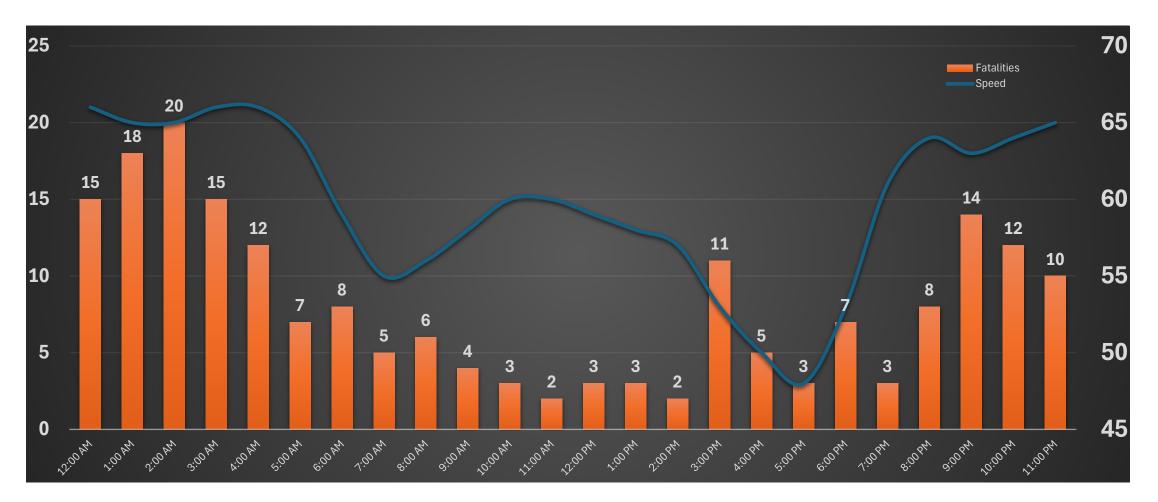
FATALITIES ON FREEWAYS AND RAMPS BY MONTH (2024)



DISTRIBUTION OF FATALITIES ON FREEWAYS AND RAMPS BY DAY OF WEEK (2024)



FATALITIES ON FREEWAYS AND RAMPS BY TIME OF DAY (2024)



Source: TxDOT Crash Record Information System

OTHER CONSIDERATIONS

Phase 1: Pilot Month of October Saturdays 9:00 pm to Sundays 3:00 am Select 2 Agencies in East and 2 Agencies in West

Phase 2: Implementation Multiple Months Weekday and Weekend Vary Time of Day Multiple Agencies



PARTNER AGENCY COORDINATION

- Draft Proposed Corridors (Before Data)
- Coordinate with Law Enforcement Agencies to Confirm Interest to Participate.
- Develop Interlocal Agreement
- Dynamic Message Sign Messaging
- Engage Media
- Pilot Workshop
- Monitor Performance Data and Meet Monthly to Discuss
- Document Results (Before and After Data)



PROPOSED SCHEDULE

Action	Meeting	Date
Action - Funding Approval	RTC	October 2022
Public Meeting		May 2025
Action - Approval of Project Selection Process	STTC	April 2025
Action - Approval of Project Selection Process	RTC	June 2025
Scoring by NCTCOG		June 2025
NCTCOG Executive Board Approval	Exe Brd	July 2025
Execute Interlocal Agreements		August / September 2025
Phase 1: Pilot		October 2025
Phase 2: Implementation		January 2026 - 2028



REQUESTED ACTION - STRATEGIC SELECTION OF SAFETY CORRIDORS

RTC Approval of:

- The Process, Criteria, and Schedule for the Strategic Selection of Safety Corridors.
- Administratively Amend NCTCOG and State Transportation Improvement Programs (TIP / STIP), as well as Other Planning and Administrative Documents.





CONTACT US

Natalie Bettger
 Senior Program Manager
 nbettger@nctcog.org | 817-695-9280

Francisco Torres Principal Transportation System Modeler ftorres@nctcog.org | 817-608-2356









Dallas-Fort Worth



Charging and Fueling Infrastructure Community Electric Vehicle Charging Grant – Site Selection Criteria and Call for Projects

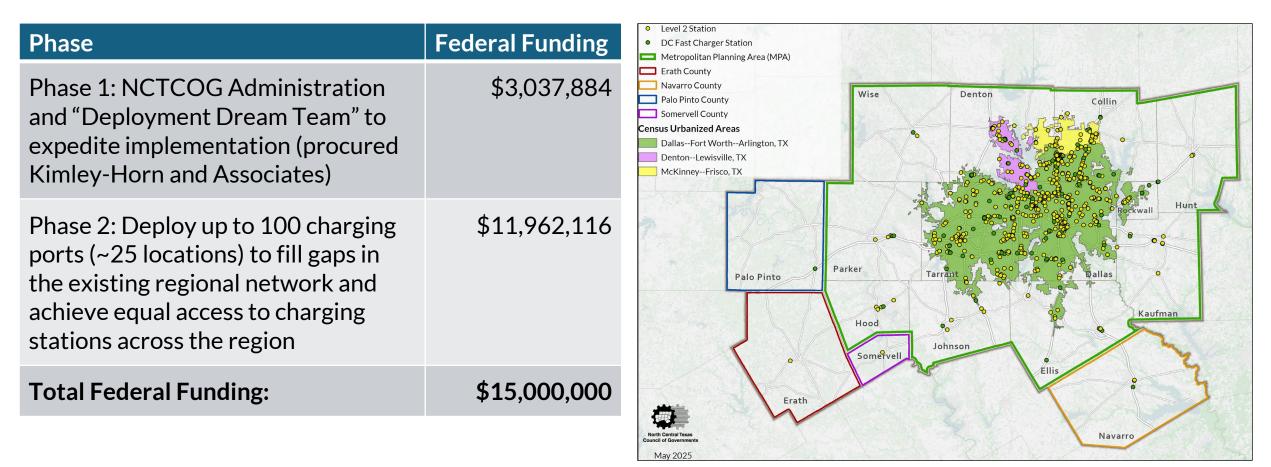
Lori Clark

Senior Program Manager & Dallas-Fort Worth Clean Cities Director

Regional Transportation Council

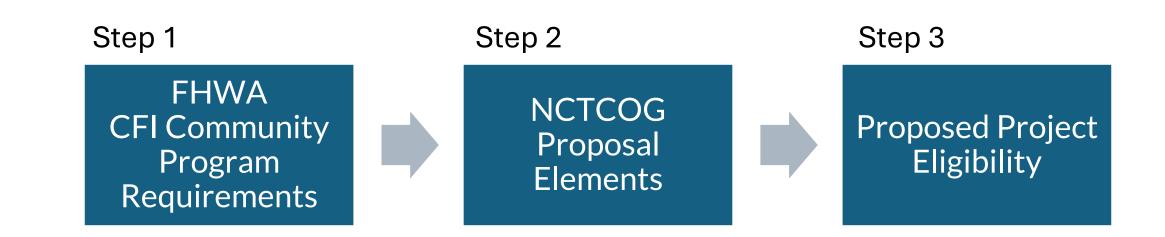
June 12, 2025

NCTCOG Charging and Fueling Infrastructure (CFI) Community Award





Steps to Selection (Phase 2)





CFI Community Program Requirements

Purpose: Federal Highway Administration (FHWA) program to reduce emissions and expand or fill gaps in access to alternative fueling infrastructure

• Focused on locations NOT along a highway

Eligible Projects: Publicly accessible electric, hydrogen, natural gas, or propane infrastructure **Eligible Costs:** Design, engineering, purchase, installation, electrical upgrades, construction, operations and maintenance (O&M)

Funding Amount: Federal share up to 80 percent of the total project cost

• Non-federal share must come from private sector (most likely the charging station vendor)

Focus Areas:

- Public Charging
- Non-single family
- Multi-modal hubs and shared-use fleets/services
- Fleet vehicles that operate in communities
- Rural areas

Other Requirements:

- Usable by individuals with disabilities
- Meet relevant standards of <u>23 CFR 680</u>, including:
 - Being "always" accessible to the public
 - Achieving 97% uptime
 - Submitting required reports



Elements from NCTCOG Proposal

Eligible Projects: Install charging stations on public sector property in the 16 county NCTCOG region

- Set Asides for Navarro, Erath, Palo Pinto and Somervell counties*
- Examples: Sports complexes, parks, city halls, community centers, libraries, multi-use service centers, transit stations, public schools (public roadway rights-of-way are not allowed)

Eligible Applicants: Public agencies, including local governments, transit agencies, school districts and universities

Security: Sites must have appropriate lighting **Procurement:** NCTCOG conducts vendor procurement(s) and includes operations and maintenance



Photo Credit: Dallas Area Rapid Transit

* = Set asides for Erath, Palo Pinto and Somervell counties pending FHWA approval



Proposed Project Eligibility

Proposed Screening Criteria:

- Comply with all FHWA program requirements (Step 1)
- Comply with elements from NCTCOG awarded proposal (Step 2)
- Located within an existing paved parking lot + meet criteria below
- Independent parallel "Deployment Dream Team" Risk Assessment

Proposed Scoring Criteria for Eligible Projects:

Areas with Insufficient Charging	Areas with Potential Demand	Public Engagement	Feasibility and Risk	
Up to 60 points	Up to 20 points	Up to 10 points	Up to 10 points	0 Points - Fatal flaw analysis
Distance from existing or planned charging stations Existing chargers do not adequately support area needs (ratio of vehicles to chargers; community/ economic development)	Location could serve multi-modal hubs or fleet shared use areas (e.g. first- or last-mile driver connection, rideshare drivers) Location could serve community fleets	Near locations recommended by the general public Facility type recommended by the general public (e.g. parks, rec centers, schools)	Demonstrated project readiness (implementation plan, strategies to drive utilization) Measures to mitigate station damage or inoperability (e.g. site security, grid integration)	"Deployment Dream Team" location risk assessment (e.g. electrical capacity, flood risk)



Charging and Fueling Infrastructure EV Charging Award Site Selection Criteria and Call for Projects

Roles and Responsibilities

Public Agency Applies to RTC Call for Projects for Site Selection

"Deployment Dream Team" consultant available to support applications and provide risk assessment

RTC Selects Public Agency Sites and Recommends Subawards

Grant pays up to 80% initial deployment capital costs plus up to 20% O&M Non-federal share to be contributed by vendor(s), including O&M payments

NCTCOG Conducts Vendor Procurement(s) (Equipment, Construction/Installation, O&M)

Opportunities for public agency input Advise on RFP requirements/expectations Participate in Consultant Selection Committee



Roles and Responsibilities

"Deployment Dream Team" Consultant Available to Guide All Parties Throughout Implementation Assist with kickoff workshop, individual site support, risk assessment, and O&M guidance

Public Agency Subrecipients Contract with Choice of Selected Vendor(s) for Implementation Must cash-flow 80% federal share to be reimbursed by NCTCOG Assume ownership of station

Local funding contribution risk begins at opening of charging station Responsible for ensuring 5 years operation (federal program requirement) Obligations end after 5 years; ongoing operations at public agency discretion

Vendor(s) Construct, Install and Provide O&M for at Least 5 Years

Provide at least 20% non-federal share (federal program requirement) Allowed to recover return on investment (allowable under federal program) Expected to pay remaining O&M Answerable to the public agency for performance, repair, O&M needs

Provide required reporting on charger utilization and uptime (federal program requirement)



Anticipated Call for Projects Schedule

Proposed Milestone	Date
STTC Info – Call for Projects	May 23, 2025
RTC Info – Call for Projects	June 12, 2025
Executive Board Info – Call for Projects	June 26, 2025
STTC Action – Call for Projects	June 27, 2025
RTC Action – Call for Projects	July 10, 2025
Executive Board Action – Call for Projects	July 24, 2025
Call for Projects Opens	July 25, 2025
Call for Projects Deadline (14 weeks)	October 31, 2025
STTC Info – Award Recommendations	December 5, 2025
RTC Info – Award Recommendations	December 11, 2025
Executive Board Info – Award Recommendations	December 18, 2025
STTC Action – Award Recommendations	January 23, 2026
RTC Action – Award Recommendations	February 12, 2026
Executive Board Action – Award Recommendations	February 26, 2026



Contact Us







Lori Clark Senior Program Manager & DFWCC Director Iclark@nctcog.org Jared Wright Senior Air Quality Planner jwright@nctcog.org Joslyn Billings Air Quality Planner jbillings@nctcog.org



North Central Texas Council of Governments



CLEAN CITIES







The second



NCTCOG PRESENTATION

PROJECT STATUS REPORT: MPO MILESTONE POLICY AND FY2025 PROJECT TRACKING UPDATE

Regional Transportation Council | June 12, 2025

transdev

BACKGROUND

- Metropolitan Planning Organization (MPO) Milestone Policy
 - Focuses on projects funded 10+ years that have not gone to construction
 - Creates agency accountability to implement projects
- Fiscal Year (FY)2025 Project Tracking
 - Focuses on projects slated for implementation in FY2025
 - Highlights potential problems in order to prevent delays
 - Provides earlier monitoring
 - Enables the Regional Transportation Council (RTC) to take corrective actions if needed to avoid accumulation of carryover balances



MPO MILESTONE POLICY ROUND 2 STATUS UPDATE



SUMMARY OF PROJECTS THAT HAVE NOT GONE TO CONSTRUCTION (JUNE 2025)¹

PROJECT CATEGORIES	NUMBER OF PROJECTS	PROJECT RATING	TOTAL FUNDING OF PROJECTS
Scheduled Letting FY2026	6	Medium Risk	\$80,991,988
Scheduled Letting FY2027	1	Low Risk	\$197,943,511
Total	7		\$278,935,499

1: To date, 14 projects have let by their established deadlines and three have been removed from the TIP at the request of the implementing agency. One project originally not on the list was added.



FISCAL YEAR 2025 PROJECT TRACKING



SUMMARY OF FY2025 CMAQ, STBG, TASA, AND CRP FUNDING

Funding	Total Federal Funding Available ¹	Federal Funding Obligated (2025) ^{2, 3, 4}	FY2025 Project Phases ⁵		Project Phases Obligated to Date
Category	June 2025	June 2025	Oct. 2024	June 2025	June 2025
CMAQ	\$83,386,312	\$29,111,269	39	33	12
STBG	\$180,037,654	\$107,991,851	63	52	26
TASA	\$41,734,302	\$2,622,224	9	4	3
CRP	\$24,469,923	\$20,583,466	2	2	2

Notes:

¹ Apportionment plus carryover

² Obligations based on the federal fiscal year, which runs from October to September

³ Obligation amounts as of 5/30/2025

⁴ When applicable, obligated amounts include funding issued on multiple projects through pre-award authority

⁵ Decreased due to phases being delayed to a later fiscal year or removed altogether



CONTACT US

Christie Gotti, Senior Program Manager cgotti@nctcog.org | 817-608-2338 Brian Dell, Program Manager bdell@nctcog.org | 817-704-5694

Cody Derrick, Senior Transportation Planner cderrick@nctcog.org | 817-608-2391

Dylan Niles, Transportation Planner II <u>dniles@nctcog.org</u> | 682-433-0512



COG Presentation

Resolution of Transit Issues in the DFW Region

- 1.) DART and Member Cities Continue to Resolve Their Problems
- 2.) Transit Agencies and Local Governments Should Implement Transit 2.0
- 3.) RTC Consider Advancing Broader Transit Conversations (P25-01)

